## Existing Bicycle Network Alameda County Unincorporated Areas - West



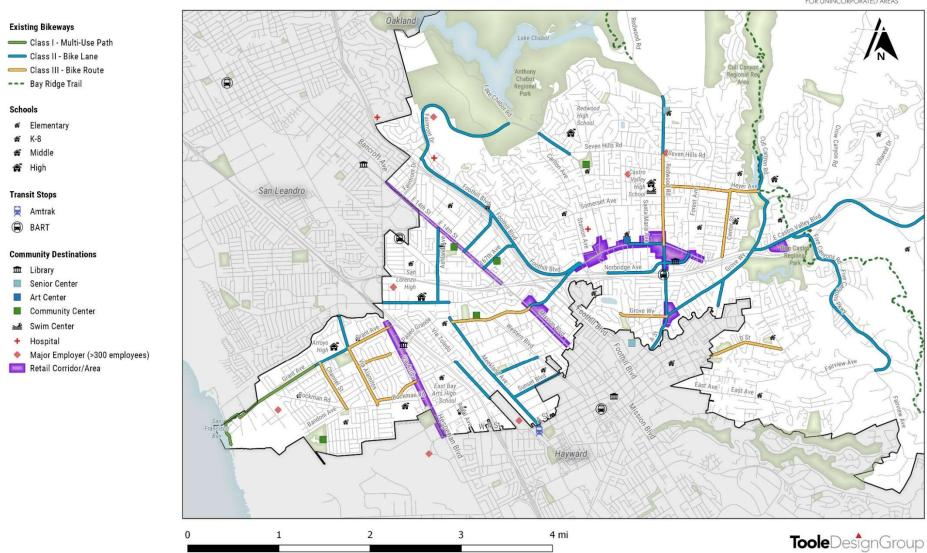


Figure D.3. Existing Bicycle Network in the Unincorporated Areas of Alameda County – West

# **Existing Bicycle Network** Alameda County Unincorporated Areas - Northwest

**Existing Bikeways** Class II - Bike Lane Class III - Bike Route --- Bay Ridge Trail

Schools A High

**Transit Stops** BART

**Community Destinations** m Library

Senior Center Art Center Community Center Swim Center + Hospital

Retail Corridor/Area



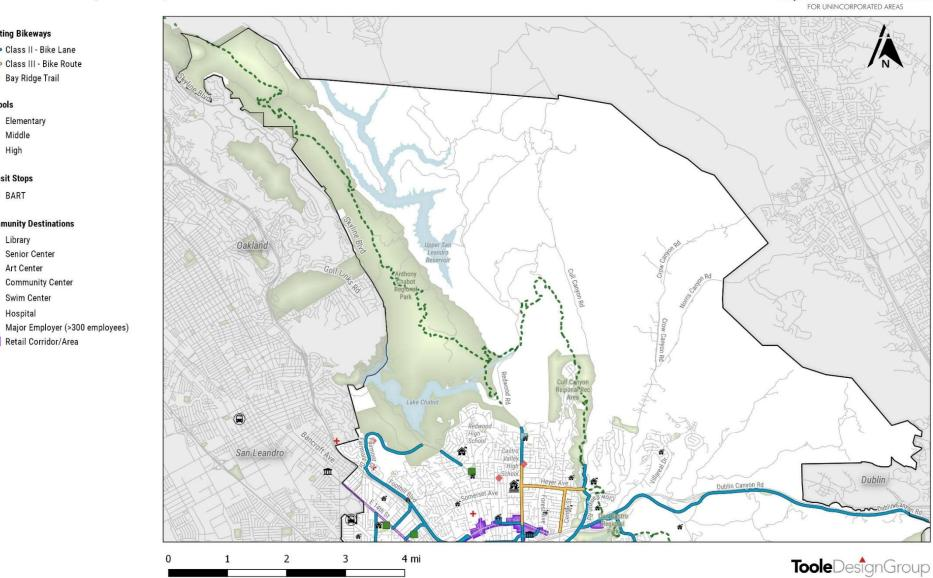


Figure D.4. Existing Bicycle Network in the Unincorporated Areas of Alameda County - Northwest

# Existing Bicycle Network Alameda County Unincorporated Areas - Central



**Toole**DesignGroup

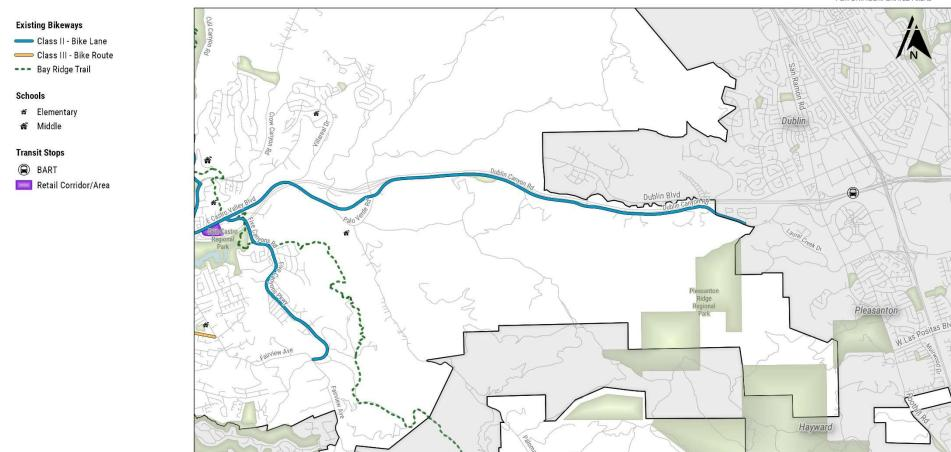


Figure D.5. Existing Bicycle Network in the Unincorporated Areas of Alameda County - Central

4 mi

2

# Existing Bicycle Network Alameda County Unincorporated Areas - Northeast

2

3

4 mi



**Toole**DesignGroup

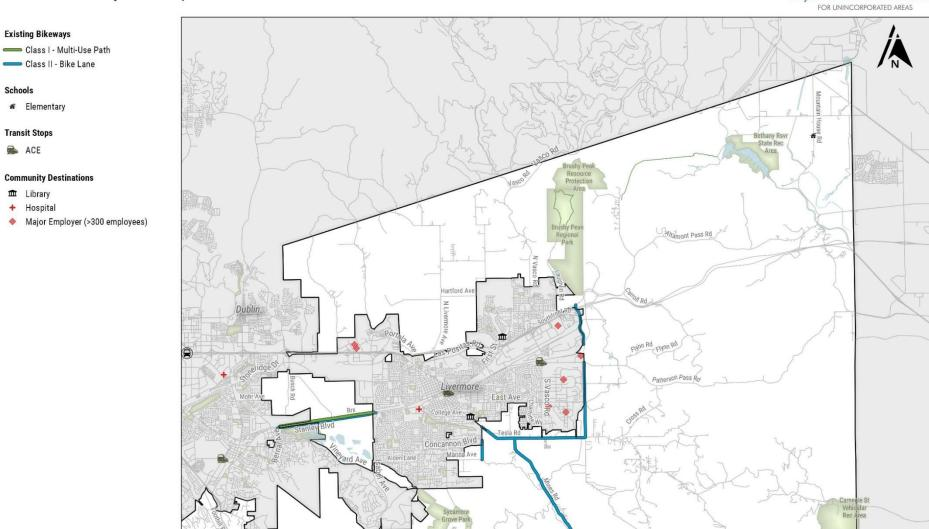


Figure D.6. Existing Bicycle Network in the Unincorporated Areas of Alameda County - Northeast

# **Existing Bicycle Network** Alameda County Unincorporated Areas - East

**Existing Bikeways** Class I - Multi-Use Path Class II - Bike Lane --- Bay Ridge Trail

Schools 

**Transit Stops** ACE BART

**Community Destinations** Library

Hospital



# FOR UNINCORPORATED AREAS Union City Major Employer (>300 employees) Fremont Camp Ohlone Regional Park **Toole**DesignGroup

Figure D.7. Existing Bicycle Network in the Unincorporated Areas of Alameda County - East Page 14